




My commision Expires: 9/27/21



NAME Charling 2.24.21 ADDRESS County of Franklin State of Dhio

Came before me Jessie Turner and signed in my presence.

Notary fignature



2.21.2 NAME ADDRESS County of Franklin State of Olino. Came before me Leah Turner and signed in my presence.

The 2-24-21 Notary Signature



NAME

ADDRESS

Ajay Garlapati 981 Francis Ave Columbus, DH 43209

2-24-21

Azay Golarat oppend Some me in Dush, 04 on 2/24 2021 and is permily kin time.

Sal & Ade 2/24/200/



JARED R NOLAN Notary Public, State of Ohio My Commission Explose November 14, 2023

SIGNATURES

1262.02 MINIMUM NUMBER OF SPACES REQUIRED (Red indicates amended items from 2020)

A minimum number of off-street parking spaces shall be provided in accordance with the following

schedule:

| | USE | REQUIRED OFF-STREET PARKING SPACES |
|------------------------------------|---|--|
| (a) (b) (c) (e <u>d</u>) | Residential in districts R-1, R-2, R-3 and R-6 Residential in district R-12 <u>Residential in district MUC</u> High-intensive commercial uses, including eating and drinking places, barber and beauty shops, quick | Two-2 spaces per dwelling unit 1.5 spaces per dwelling unit 1 space per dwelling unit One space per 250 square feet of net floor area |
| (<u>de</u>) (e <u>f</u>) | and drinking places, barber dra similar uses service food stores, cafeteria and similar uses Low-intensive commercial uses, including home furnishings and large item display establishments Special commercial uses with unique parking characteristics, e.g. hotel, theater or bowling alley | One space per 500 square feet of net floor area Based on substantiated user estimates, but in no case less than one space per 500 square feet of net floor area |
| (fg) (gh) | Retail sales, service or office uses, not classified above Public and quasi-public uses | Soo square tect of net more than the format of the space per 300 square feet of net floor area One per 5 seats in any public assembly area, or 1 space per 400 square feet of net floor area if no assembly area exists |

Bridgette Tupes 231625. LivingstonAve. Cols. OH 43209

NAME

Fehd Massen For Mans

Julie Mosca (Signing off a, b, c, d, g, h only)

JUHN MOSCA

Ma Jason Markey Timothy 6: Modium TIFFANG CAWFIELD Melun Aulapati 981 Francis fue.

ADDRESS

994 Francis Ave

987 Francis Ave

987 FRANCES AVE

980 College Are

956 Pleasant Ridge

990 FRANCIS AVE

CONDITIONAL USE

The proposed project at 2300 E Livingston Avenue is requesting 2 conditional uses for the current Commercial Service district (CS), one for residential use on the first floor, and another for residential use on floors above the first floor (ordinance 1254.09). The Bexley code (1226.12) clearly states when a conditional use request can be approved. Bexley's code is clear on the circumstance that a conditional use is to be approved by BZAP. To reiterate, phrases like, "if, and only if", "intent of the zoning district in which the property is located", "harmoniously with adjacent uses and structures", and finally "if the applicant PROVES the following factors are met", are used. This project does not meet the requirements to be granted TWO conditional uses.

Below is the code followed by reasons for each letter (a-h) as to why the criteria are not met. This is evidence that BZAP shall not approve these two conditional use requests for this project, as is.

1226.12 CONDITIONAL USES

The Board of Zoning and Planning shall have the power to approve applications for Conditional Uses specified in Chapters 1252 and 1254. The proposed use shall be approved if, and only if, it meets the intent of this Zoning Code and the intent of the zoning district in which the property is located, fits harmoniously with adjacent uses and structures and complies with all other provisions of this Zoning Code. The Board of Zoning and Planning has no obligation to approve a Conditional Use. This Zoning Code assumes that conditionally permitted uses are not appropriate unless an applicant proves that the use will not be detrimental to the public health, safety, or general welfare of the City or the neighborhood in which it is proposed. Such uses shall only be approved if the applicant proves all the following factors are met:

(a) The use is consistent with the goals and policies of any adopted plans of the City of Bexley, including, but not limited to, the Main Street Guidelines.

(b) The use will not have a negative impact on the neighboring land uses and the larger community because of the differences between the proposed use and existing uses in the community.

(c) The use will not be hazardous to or have a negative impact on existing or future surrounding uses.

(d) The property and any proposed modifications meet or satisfy the lot/yard or height requirements in the code and other general code provisions including landscape requirements, parking standards, and storm drainage requirements as existing or as may be adopted, except that BZAP may grant minor area variances necessary for the proposed conditional use.

(e) The use does not create an undue burden on existing public facilities and services such as street, utilities, schools or refuse disposal.

(f) The use is consistent with and/or furthers the City's economic goals and will not decrease property values or have a negative economic impact.

(g) The use is in character and keeping and compatible with the adjacent structures and uses.

(h) Any proposed construction will not result in the destruction, loss, or damage of a natural, scenic, or historic feature of major importance

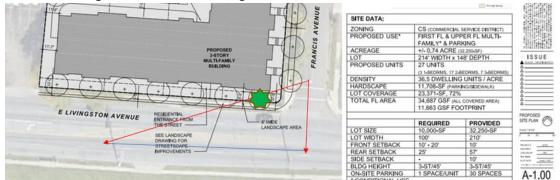
(a) Southwest Bexley's Master Plan (Southwest Bexley Strategic Framework) is not being followed in both terms of use and placement. Below are two maps from this plan ☆ indicates 2300 E Livingston). All multi-family and affordable housing is west of College Ave and ALL of the first floor uses are commercial for every building incorporating multifamily housing along Livingston Ave. The plan further supports the idea of first floor commercial use along Livingston Ave stating, "new buildings should be multi story and mixed use with street activating commercial use at the street level and affordable and market rate housing as part of the floors above". Twice, outlined options specify to, "limit housing east of Pleasant Ridge Avenue to single family housing". Not one single option suggests first floor, let alone in entirety, multifamily housing along Livingston. The proposed project completely ignores SW Bexley Master Plan.



Southwest Bexley Strategic Framework Focus Areas



- (b) This project will negatively impact the use of the surrounding single family residential neighborhood. Multiple times, the SW Bexley Master Plan talks about the importance of protecting SW Bexley's single family fabric stating, "over-crowded housing poses a threat to the character of the single family neighborhood". According to the radius covering the households in standing, and based on and the # of bedrooms in those homes, the bedroom density for the area will be over doubled. Furthermore, the density listed on the applicant's A-1.00 print for the project (36.5 dwelling units/acre) is about 12 times that of Bexley's current density (4752 households and 1561.6 acres in 2019). This project is exactly what the SW Bexley plan was trying to protect the single family area from.
- (c) Access to Livingston Ave will become hazardous due to the obstruction of view this proposed building will create. There is no evidence that Columbus has been worked with and a traffic control devise is being placed to allow for safe travel between Francis Ave and Livingston Ave. Furthermore, the current curb-cut on Livingston Ave is being removed per the proposed plans. This hazard will be further increased with street parking filling up Francis Ave, narrowing the path for incoming traffic. The below image illustrates the created hazard:



NOTE: Currently, one of the proposed trees (marked by 本) would further obstruct this line of sight.

With a vehicle traveling at the Speed Limit (35 MPH), you have 7 seconds during a left turn from Francis onto Livingston before a vehicle just out of sight when you start the turn travels the distance shown by the blue line (360ft). A vehicle would be crossing 2 lanes and entering into the lane it's turning into and with 7 seconds before a collision, if the oncoming vehicle doesn't see the turning vehicle and slam on the breaks in time. This is absurd and absolutely creates a hazardous situation.

- (d) See Page 5 of this document.
- (e) There has been no evidence of adequate funding for Bexley's schools to offset the burden of an increase in students that this project will cause. The applicant has the duty to PROVE these things and have yet to do so. Another burden will be on emergency services that currently use Francis Ave as a gateway into Bexley. With street parking filling up the portion of Francis Ave between Livingston Ave and Pleasant Ridge, it will be hard, if even possible, for the large fire trucks to use their standard path into certain areas of Bexley.

- (f) No evidence has been provided that this project will not reduce property values. A study at Stanford looking at impacts of affordable housing projects on surrounding property values concluded, "construction in neighborhoods with a median income above \$54,000 leads to housing price declines." Bexley's median household income is above \$54,000.
- (g) The proposed project has yet to submit a structural plan that is compatible with the adjacent structures. If BZAP were to approve this use without sending it back to ARB first to make sure compatible plans are submitted, then BZAP is overlooking this requirement and the code states that ALL the factors must be met for approval:

"Such uses shall only be approved if the applicant proves **all** the following factors are met"

One notable aspect, aside from aesthetics, that has been missing from the submitted plans is a green space on the property. Homes in Bexley, including multifamily, have green space. Francis Ave is a street that is know for the longer lots that provide an above average green space when compared to most of South Bexley. Providing no green space, shows the lack of interests this project has in creating compatibility and harmony with the other residential use of the area.

(h) Bexley is a community known for its trees. So much so, Bexley was the first city in the United States to be accredited as an Arboretum by Morten Register of Arboreta. According to Morten:

"The key feature of the Bexley Arboretum is its street trees. This tree canopy adds to the community's beauty, creates a pedestrian friendly setting, absorbs carbon dioxide while releasing oxygen, filters pollutants..."

The current "street trees" on this property, particularly on the Francis Ave side, are very old and set Bexley apart from the surrounding Columbus area. Removal of these trees would make this property blend in with some Columbus areas, but not Bexley and certainly not Francis Ave. Keeping these old trees, a feature of major importance in Bexley, should be part of any future plan at this site.

PARKING

Commercial Service (CS) and Mixed Used Commercial (MUC) are two separate districts with their own set of regulations per the Bexley codified ordinance (CHAPTER 1254); however, Bexley ordinance 1262.02c, an MUC, is being used to justify parking of 1/unit for this project.

REMINDER: It took ~4 years for the review and approval of the 2020 amendments to be added to the codified ordinance that changed 1262.02(c) to include the specification of "Residential in district MUC" and if the INTENT was for this code to apply to district CS, the amendment would have stated that. The City, without due process, can't change this code and apply it to any district they see fit.

According to Bexley's codified ordinances, here are additional reasons why this parking requirement doesn't fit this project and there was never INTENT in the code for it to be used for the CS district:

1254.03 MIXED USE COMMERCIAL DISTRICT (MUC).

The purpose of this District designated by the symbol "MUC" in this zoning code and on the official zoning map is to allow and encourage a strong local shopping and business center in the City.

This project has zero commercial use and no shopping/business aspects. When looking at parking requirements in code 1262.03, that is an important aspect because both uses have different parking space requirements that are to be added together when calculating the number of spaces.

1262.03 CALCULATING THE NUMBER OF SPACES REQUIRED.

Required off-street parking spaces shall be calculated in accordance with the following provisions:

(a) Where two or more uses are provided on the same lot, the total number of spaces required shall equal or exceed the sum of their individual requirements unless the types and character of uses are demonstrated to be compatible as evidenced in a submitted parking plan to the BZAP.

As seen in the N Cassady "sister" project (below), there is a requirement of 1 space/250sqft for the commercial portion. As a result of this mixed use, off street parking is directly increased on the lot and the total # would be well over 1.5 spaces/unit, without a variance.

| SITE DATA: | | Abhanal is a straight and a straight | | | |
|--|---|--|--|--|--|
| ZONING | MUC (MIXED-USE CO | OMMERCIAL) | Total and total | | |
| PROPOSED USE | RETAIL, UPPER | RETAIL, UPPER FL MULTI- | | | |
| | FAMILY, & PARK | NG | STATE CONTRACTOR CONTR | | |
| ACREAGE | +/- 0.39 ACRE (16 | 850-SF) | A DAMAGE AND A DAM | | |
| LOT | 140' WIDTH x 120 | DEPTH | PLE 0 PLE 0 PL | | |
| PROPOSED UNITS | 16 UNITS (12 1-BED | RMS, 04 2-BEDRMS) | ISSUE | | |
| DENSITY | 41.0 DWELLING | UNITS / ACRE | | | |
| HARDSCAPE | 5,584-SF (PARKING | SIDEWALK) | <u>A</u> | | |
| LOT COVERAGE | 13,420-SF, 80% | | Å | | |
| TOTAL FL AREA | 22,447 GSF (ALL C | OVERED AREA) | <u> </u> | | |
| INCL. 520-SF EXPANSION | 7,833 GSF FOOT | PRINT | <u>^</u> | | |
| | REQUIRED | PROVIDED | | | |
| | | | | | |
| FRONT SETBACK | 0' - 15' | 0' | PROPOSED | | |
| REAR SETBACK | 10' | 42' | SITE PLAN | | |
| | | | | | |
| SIDE SETBACK | | 14' | SCALE / = 10-01 | | |
| PLUG HEIGHT | 3-ST | 14' 3-31 | SCALE 7 = 10-07 | | |
| OLUG HEIGHT | | 3-01 | 0 15 30 60 PROJECT # | | |
| OLUG HEIGHT ON-SITE PARKING RESIDENTIAL | 1/UNIT (16) | | 0 19 30 60 | | |
| ON-SITE PARKING RESIDENTIAL RETAIL (3,650-SF) | 1/UNIT (16) 1/250-SF (15) | 3-51 14 OFF-ST * | 0 15 30 60 PROJECT # 20183 | | |
| ON-SITE PARKING RESIDENTIAL RETAIL (3,650-SF) TOTAL | 1/UNIT (16) 1/250-SF (15) 31 SPACES | 3-51 14 OFF-ST * 14 SPACES * | (7 15 307 607 (7 15 307 607 (900,807 # 20163 (90,40487 (11,10,468 | | |
| ON-SITE PARKING RESIDENTIAL RETAIL (3,650-SF) | 1/UNIT (16) 1/250-SF (15) 31 SPACES | 3-51 14 OFF-ST * 14 SPACES * | 0 15' 30' 60' PROJECT # 20143 CRAINERY 20143 CRAINERY 80L PALINARE 80L PALINARE 20143 | | |

1254.05 COMMERCIAL SERVICE DISTRICT (CS).

This District, designated by the symbol "CS" in this Zoning Code and on the official zoning map, is an area of the City that is presently developed for primarily quick-stop commercial service use. While quality development standards are encouraged, it is acknowledged that this district allows individual site off-street parking and convenient automobile access. Its use should be protected from conflicting activities and incompatible scales. Where occurring at the border of the City, development standards should reflect those of adjacent community development practices where appropriate.

The proposed project is far from "quick stop commercial" use AND Columbus (the adjacent community) development standards for the min # of spaces states:

*3312.49 Minimum number of parking spaces required. (*COLUMBUS CODE)

The number of off-street parking spaces required for various uses shall be no less than as set forth in the parking requirements tables...

Table 1. Parking requirements for residential uses

| LAND USE | SPACES | SPACES | BICYCLE |
|--|---------------|---------|---------|
| LAND USE | MINIMUM | MAXIMUM | PARKING |
| RESIDENTIAL USES | | | |
| 1, 2, or 3 dwelling units | 2 per unit | NA | NA |
| 4 or more dwelling units | 1.5 per unit | NA | Yes |
| Rest home, nursing home, or nome for the aging | 0.75 per unit | NA | Yes |
| Civic spaces, plazas, clubhouses, and recreational areas | NA | NA | Yes |

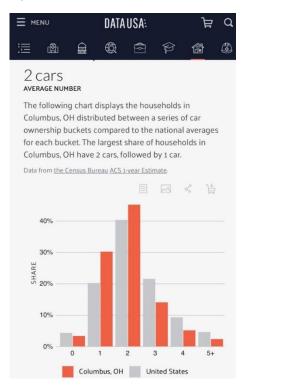
Therefore, when applying the "adjacent development practices" per COLUMBUS CODE 3312.49, the proposed project, again, falls short for adequate parking.

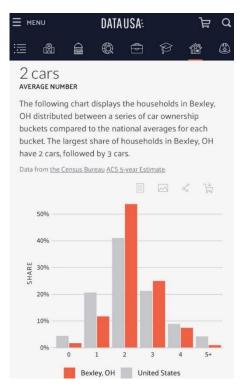
1226.12 CONDITIONAL USES.

The Board of Zoning and Planning shall have the power to approve applications for Conditional Uses specified in Chapters <u>1252</u> and <u>1254</u>. The proposed use shall be approved if, and only if, it meets the intent of this Zoning Code and the intent of the zoning district in which the property is located, fits harmoniously with adjacent uses and structures and complies with all other provisions of this Zoning Code. The Board of Zoning and Planning has no obligation to approve a Conditional Use. This Zoning Code assumes that conditionally permitted uses are not appropriate unless an applicant proves that the use will not be detrimental to the public health, safety, or general welfare of the City or the neighborhood in which it is proposed. Such uses shall only be approved if the applicant proves the following factors are met:

This project doesn't meet factor (d) in relation to the parking requirements.

Below is evidence to support, even IF a variance should be requested, the proposed number of spaces is not adequate.





Using this data, a suggested number of parking spaces (based off of the number of vehicles that would be owned by 27 households) can be caculated as shown below:

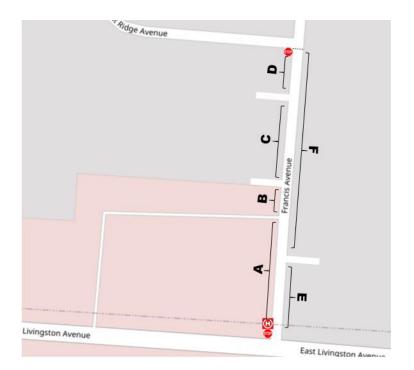
| COLUMBUS | | | | | | |
|----------------|-------|--------------------------|-----------|--|--|--|
| Cars/Household | % | units/27 units | # of Cars | | | |
| 0 | 3.3% | 0.89 | 0.00 | | | |
| 1 | 30.0% | 8.10 | 8.10 | | | |
| 2 | 45.0% | 12.15 | 24.30 | | | |
| 3 | 14.0% | 3.78 | 11.34 | | | |
| 4 | 5.1% | 1.38 | 5.51 | | | |
| 5+ | 2.3% | 0.62 | 3.11 | | | |
| | | Total Vehicles @ 27units | 52 | | | |

| BEXLEY | | | | | |
|----------------|-------|--------------------------|-----------|--|--|
| Cars/Household | % | units/27 units | # of Cars | | |
| 0 | 1.6% | 0.43 | 0.00 | | |
| 1 | 12.0% | 3.24 | 3.24 | | |
| 2 | 54.0% | 14.58 | 29.16 | | |
| 3 | 25.0% | 6.75 | 20.25 | | |
| 4 | 7.4% | 2.00 | 7.99 | | |
| 5+ | 0.9% | 0.23 | 1.15 | | |
| | | Total Vehicles @ 27units | 62 | | |

As shown above, the proposed lot with 28 spaces (not including the 2 handicap space) would be 24 cars short with the Columbus cars/household averages and 34 cars short with Bexley's. These numbers suggest the need to double the current number of spaces to accommodate for the tenats and have an allowance for visitors. Hypothetically, assuming not a single family owns more than 2 cars, the above data is changed to remove all the 3, 4 & 5+ Cars/Household's percentages and add them to the 1 car/household's percentage. As you can see below, the proposed lot would STILL be significantly short on parking spaces.

| COLUMBUS | | | | | | |
|----------------|-------|--------------------------|-----------|--|--|--|
| Cars/Household | % | units/27 units | # of Cars | | | |
| 0 | 3.3% | 0.89 | 0.00 | | | |
| 1 | 51.4% | 13.88 | 13.88 | | | |
| 2 | 45.0% | 12.15 | 24.30 | | | |
| 3 | 0.0% | 0.00 | 0.00 | | | |
| 4 | 0.0% | 0.00 | 0.00 | | | |
| 5+ | 0.0% | 0.00 | 0.00 | | | |
| | | Total Vehicles @ 27units | 38.2 | | | |

| BEXLEY | | | | | |
|----------------|-------|--------------------------|-----------|--|--|
| Cars/Household | % | units/27 units | # of Cars | | |
| 0 | 1.6% | 0.43 | 0.00 | | |
| 1 | 45.3% | 12.23 | 12.23 | | |
| 2 | 54.0% | 14.58 | 29.16 | | |
| 3 | 0.0% | 0.00 | 0.00 | | |
| 4 | 0.0% | 0.00 | 0.00 | | |
| 5+ | 0.0% | 0.00 | 0.00 | | |
| | | Total Vehicles @ 27units | 41.4 | | |



On the map above, there are 6 on-street areas (A-F) that are currently used for parking (North on Francis Ave and all of Pleasant Ridge is posted permit parking, there is no parking on Livingston Ave). Measurements were taken of each area to determine the maximum number of vehicles (using the average length of Ohio most popular cars at about 16 ft) that could legally park in each area based on Bexley code 452.03*. Below are those findings:

| A: 3 |
|-----------------------------------|
| B: 0 |
| C: 3 |
| D: 1 |
| E: 2 |
| F: 9 |
| ON-STREET DARKING SDACES 18 MAYIM |

TOTAL ON-STREET PARKING SPACES: 18 MAXIMUM

With the current homes using these street parking areas and Capitol students who don't want to pay for parking but don't have closer non-permit parking areas, there isn't room for "overflow" from the proposed apartment building.

*PROHIBITED STANDING OR PARKING PLACES:

- 5ft from driveways
- 10ft from fire hydrants
- 20ft from crosswalk at an intersection
-30ft from stop sign

As evident, not only would the current proposed number of parking spaces place undue burdens on neighbors and future tenants, it would be arbitrary to allow code 1262.02(c) to be applied to this project.

Referenced Bexley Ordinances & Zoning Map

1226.12 CONDITIONAL USES

The Board of Zoning and Planning shall have the power to approve applications for Conditional Uses specified in Chapters 1252 and 1254. The proposed use shall be approved if, and only if, it meets the intent of this Zoning Code and the intent of the zoning district in which the property is located, fits harmoniously with adjacent uses and structures and complies with all other provisions of this Zoning Code. The Board of Zoning and Planning has no obligation to approve a Conditional Use. This Zoning Code assumes that conditionally permitted uses are not appropriate unless an applicant proves that the use will not be detrimental to the public health, safety, or general welfare of the City or the neighborhood in which it is proposed. Such uses shall only be approved if the applicant proves all the following factors are met:

(a) The use is consistent with the goals and policies of any adopted plans of the City of Bexley, including, but not limited to, the Main Street Guidelines.

(b) The use will not have a negative impact on the neighboring land uses and the larger community because of the differences between the proposed use and existing uses in the community.

(c) The use will not be hazardous to or have a negative impact on existing or future surrounding uses.

(d) The property and any proposed modifications meet or satisfy the lot/yard or height requirements in the code and other general code provisions including landscape requirements, parking standards, and storm drainage requirements as existing or as may be adopted, except that BZAP may grant minor area variances necessary for the proposed conditional use.

(e) The use does not create an undue burden on existing public facilities and services such as street, utilities, schools or refuse disposal.

(f) The use is consistent with and/or furthers the City's economic goals and will not decrease property values or have a negative economic impact.

(g) The use is in character and keeping and compatible with the adjacent structures and uses.

(h) Any proposed construction will not result in the destruction, loss, or damage of a natural, scenic, or historic feature of major importance.

An approved Conditional Use must be substantially operational within 2 years of its approval. Applications for any construction permits necessary for the operation of the Conditional Use must be filed within 1 year of approval. A Conditional Use permit may be revoked by BZAP if the Board finds the conditions of approval of the existing Conditional Use permit are not met or maintained, the property ceases to be operated as an approved Conditional Use, or the continuance of the Conditional Use would pose a substantial risk to the public health, safety

CHAPTER 1254 COMMERCIAL & INSTITUTIONAL DISTRICT REGULATIONS

- 1254.01 Establishment and intent generally.
- 1254.02 Compliance with regulations.
- 1254.03 Mixed Use Commercial District (MUC).
- 1254.04 General Commercial District (GC).
- 1254.05 Commercial Service District (CS).
- 1254.06 Main Street District (MS).
- 1254.07 Open Space District (OS).
- 1254.08 Campus Planning District (CP).
- 1254.09 Identification of uses.
- 1254.10 District regulations.
- 1254.11 Mixed Use Commercial (MUC) design standards.
- 1254.12 Commercial Service District (CS) design standards.
- 1254.13 Main Street District (MS) design standards.
- 1254.14 Main Street District special permits.
- 1254.15 Side yards in commercial areas.
- 1254.16 Erection of more than one principal structure on a lot.
- 1254.17 Accessory uses and structures in Commercial and Institutional Districts.
- 1254.18 Development within a common commercial facility.

1254.09 IDENTIFICATION OF USES

Uses specifically listed for one district but not included in another are intentionally omitted from the latter; uses specifically listed as Conditional Uses but not included as permitted uses are intentionally omitted as permitted uses. Uses not specifically defined in this Zoning Code carry their customary meanings. Questions of definition pertaining to uses allowed shall be decided by the Board of Zoning and Planning based on the intent of this Zoning Code and the intent of any district in question. Uses not listed as permitted or conditional in the following table are prohibited. Permitted uses are designated by "P" and Conditional Uses by "C" below:

| USESMUCCSGCCP: ZONE 1CP: ZONE 2OSRetail sales to include general merchandise, food, apparel and accessories, home furnishings and equipment, drug stores, gift and specialty shops, sporting goods, office supplies and hardwarePPPPPRetail services to include photographic studios, dry cleaners, barber and beauty shops, and small item repair servicesPPPPP-P-Retail sales providing a special convenience service-C <td< th=""><th colspan="4">ZONING DISTRICT USES – COMMERCIAL / INSTITUTIONAL</th><th></th></td<> | ZONING DISTRICT USES – COMMERCIAL / INSTITUTIONAL | | | | | | |
|--|---|--------|-----|--------|--------|--------|----|
| merchandise, food, apparel and accessories, home furnishings and equipment, drug stores, gift and specialty shops, sporting goods, office supplies and hardware Retail services to include photographic studios, dry cleaners, barber and beauty shops, and small item repair services Retail services to include photographic studios, dry cleaners, barber and beauty shops, and small item repair services Retail sales providing a special - C C Automotive repair Automotive repair P P C P - Restaurant P P C P - Restaurant P P C P - Restaurant P P C P - Reverage / liquor store Beverage / liquor store C C C C C Dwelling units on first floor C C C P C Essential services P P P P P P P P Outdoor facility in association with other permitted use as specified in Main Street Guidelines Outdoor facility in association with other permitted use as specified in Main Street Guidelines Dutdoor facility in association with other permitted use torive-through or outdoor facility in association with anon-food permitted use other than outdoor display Drive-through or action office uses similar office uses and fulfilling intent of the district Bed and Breakfast C C C C C C C C C Boarding House C C C C C C C C Dutuese C C C C C C C C C C Dutuese C C C C C C C C C C C Dutuese C C C C C C C C C C C Dutuese C C C C C C C C C C C C Dutuese C C C C C C C C C C C C C Dutuese C C C C C C C C C C C C C C C C Dutuese C C C C C C C C C C C C C C C C C C C | USES | MUC | CS | GC | | | OS |
| accessories, home furnishings and equipment, drug stores, gift and specialty shops, sporting goods, office supplies and hardware Retail services to include photographic studios, dry cleaners, barber and beauty shops, and small item repair services Retail sales providing a special convenience service Automotive repair Automotive repair Automotive repair Automotive service stations / car wash P Retail sales providing a special convenience service Automotive service stations / car wash P Retail sales providing a special C Automotive repair Automotive service stations / car wash P Retail sales providing a special C Automotive service stations / car wash P Retail service, business, professional and similar office uses D Welling units on first floor C C C C Dwelling units on first floor C C C C C C C C C C C C C C C C C C | Retail sales to include general | Р | Р | Р | | Р | |
| equipment, drug stores, gift and specialty shops, sporting goods, office supplies and hardwarePPPRetail services to include photographic studios, dry cleaners, barber and beauty shops, and small item repair servicesPPPP-PRetail seles providing a special convenience service-CAutomotive repair Automotive service-CCRestaurant Beverage / liquor store Dwelling units on first floor Dwelling units above first floor Outdoor facility in association with other permitted use as specified in Main Street GuidelinesPPPPPPPPDrive-through or outdoor facility in association with ood service, where permitted by Bexley City Charter-CC </td <td></td> <td></td> <td></td> <td></td> <td></td> <td></td> <td></td> | | | | | | | |
| specialty shops, sporting goods, office | | | | | | | |
| supplies and hardware P | | | | | | | |
| Retail services to include photographic studios, dry cleaners, barber and beauty shops, and small item repair servicesPPP-PRetail sales providing a special convenience service-CAutomotive repair convenience service-CCAutomotive service stations / car wash automotive service stations / car wash automotive service service-CC< | | | | | | | |
| studios, dry cleaners, barber and beauty shops, and small item repair services Retail sales providing a special Convenience service Automotive repair Automotive repair Automotive repair Automotive repair Automotive repair Automotive service stations / car wash P Restaurant P Beverage / liquor store Administrative, business, professional and similar office uses Dwelling units on first floor C Essential services P Outdoor facility in association with other permitted use as specified in Main Street Guidelines Drive-through or outdoor facility in association with a non-food permitted use other than outdoor display Drive-through in association with food service, where permitted by Bexley City Charter Hotel or motel C C C C C C C C C C C C C C C C C C C | | | | | | | |
| shops, and small item repair services - | | Р | Р | Р | - | Р | - |
| Retail sales providing a special convenience service-CAutomotive repair-CCAutomotive service stations / car wash-CCRestaurantPPC-PTavernPCC-PBeverage / liquor storeCCAdministrative, business, professional and similar office usesPPPP-Dwelling units on first floorCCCCDwelling units above first floorPCPCCoutdoor facility in association with other permitted use as specified in Main Street GuidelinesPPPPPPDrive-through or outdoor facility in association with non-food permitted use other than outdoor displayCCCDrive-through in association with food service, where permitted by Bexley City CharterCCCCMotel or motelCCCCCBed and BreakfastCCCDrive-through in association with food service, where permitted uses and fulfilling intent of the district-CCBed and BreakfastC </td <td></td> <td></td> <td></td> <td></td> <td></td> <td></td> <td></td> | | | | | | | |
| convenience servicecAutomotive repair-CC-Automotive repair-CAutomotive service stations / car wash-CRestaurantPPC-PTavernPCPBeverage / liquor storeCC-Administrative, business, professional and similar office usesPPP-Dwelling units on first floorCCCDwelling units above first floorPCPCPPPPAccessory structuresPPPPPOutdoor facility in association with other permitted use as specified in Main Street GuidelinesDrive-through or outdoor facility in association with a non-food permitted use other than outdoor displayCCHotel or motelCCCHotel or motelCCC-CBed and BreakfastCCPublic usesCCCCCCCCCOutdoor facility in association with food service, where permitted by Bexley City CharterHotel or | | | C | | | | |
| Automotive repair-CCAutomotive service stations / car wash-CRestaurantPPC-PTavernPCPBeverage / liquor storeCC-C-Administrative, business, professional and similar office usesPPPP-PDwelling units on first floorCCCCCDwelling units above first floorPCPPDwelling units above first floorPCPPAccessory structuresPPPPPPPOutdoor facility in association with other permitted use as specified in Main Street GuidelinesCCDrive-through or outdoor facility in association with anon-food permitted use other than outdoor displayCCCDrive-through in association with food service, where permitted by Bexley City CharterCCCHotel or motelCCCC-CBed and BreakfastCCCBoarding House-CCCC </td <td></td> <td>-</td> <td>L L</td> <td></td> <td>-</td> <td>-</td> <td>-</td> | | - | L L | | - | - | - |
| Automotive service stations / car wash-CRestaurantPPC-P-TavernPC-P-Beverage / liquor storeCC-Administrative, business, professional and similar office usesPPPPDwelling units on first floorCCCCDwelling units above first floorPCPCEssential servicesPPPPPPAccessory structuresPPPPPPOutdoor facility in association with other permitted use as specified in Main Street GuidelinesCCDrive-through or outdoor facility in association with aon-food permitted use other than outdoor displayCCCDrive-through in association with food service, where permitted by Bexley City CharterCCCMotel or motelCCCC-CBed and BreakfastCCCBoarding HouseCDrive-through or outdoor facility in ce where permitted uses similar to permitted uses and fulfilling intent of the districtCCC <td></td> <td>-</td> <td>C</td> <td>C</td> <td></td> <td></td> <td></td> | | - | C | C | | | |
| RestaurantPPC-PTavernPCP-Beverage / liquor storeCCAdministrative, business, professional and similar office usesPPP-C-Dwelling units on first floorCCCCCDwelling units above first floorPCPPCEssential servicesPPPPPPPAccessory structuresPPPPPPPOutdoor facility in association with other permitted use as specified in Main Street Guidelines | | - | ~ | C | | - | - |
| TavernPC-PBeverage / liquor storeCC-Administrative, business, professional and similar office usesPPPP-Dwelling units on first floorCCCCDwelling units above first floorPCPCEssential servicesPPPPPPPAccessory structuresPPPPPPOutdoor facility in association with other permitted use as specified in Main Street GuidelinesDrive-through or outdoor facility in association with use other than outdoor displayCCCDrive-through in association with food service, where permitted by Bexley City Charter-CCC | | - D | | | | - D | |
| Beverage / liquor storeCC-Administrative, business, professional and similar office usesPPPP-PDwelling units on first floorCCCCCCDwelling units above first floorPCPPPPPDwelling units above first floorPCPCCC< | 11001010111 | - | - | | | - | - |
| Administrative, business, professional and similar office usesPPPPAdministrative, business, professional and similar office usesPPPPPDwelling units on first floorPCCCDwelling units above first floorPCPPCEssential servicesPPPPPPPPAccessory structuresPPPPPPPOutdoor facility in association with other permitted use as specified in Main Street GuidelinesOutdoor facility in association with other through or outdoor facility in association with a non-food permitted use other than outdoor displayCCCDrive-through in association with food service, where permitted by Bexley City Charter-CC <td>1010111</td> <td>· ·</td> <td></td> <td></td> <td></td> <td></td> <td></td> | 1010111 | · · | | | | | |
| and similar office usesCCCCCDwelling units on first floorPCCCDwelling units above first floorPPPPPPPEssential servicesPPPPPPPPAccessory structuresPPPPPPPPOutdoor facility in association with other permitted use as specified in Main Street GuidelinesPCCOutdoor facility in association with permitted use-CCC <td></td> <td></td> <td></td> <td></td> <td></td> <td></td> <td></td> | | | | | | | |
| Dwelling units on first floorCC-CCDwelling units above first floorPPPPEssential servicesPPPPPPAccessory structuresPPPPPPOutdoor facility in association with other permitted use as specified in Main Street GuidelinesPPPPPOutdoor facility in association with permitted use-CCOutdoor facility in association with permitted use-CCDrive-through or outdoor facility in association with a non-food permitted use other than outdoor displayCCCDrive-through in association with food service, where permitted by Bexley City Charter-CC <td< td=""><td></td><td>P</td><td>P</td><td>r</td><td></td><td>r</td><td></td></td<> | | P | P | r | | r | |
| Dwelling units above first floorPC-PP <th< td=""><td></td><td>6</td><td>C</td><td></td><td></td><td>6</td><td>C</td></th<> | | 6 | C | | | 6 | C |
| Essential servicesPPPPAccessory structuresPPPPPOutdoor facility in association with other permitted use as specified in Main Street GuidelinesPPPPPOutdoor facility in association with permitted useOutdoor facility in association with permitted use-CCDrive-through or outdoor facility in association with a non-food permitted use other than outdoor displayCCDrive-through in association with food service, where permitted by Bexley City Charter-CC< | | | | | | | |
| Accessory structuresPPPPPPOutdoor facility in association with other permitted use as specified in Main Street GuidelinesPOutdoor facility in association with permitted use-CCDrive-through or outdoor facility in association with a non-food permitted use other than outdoor displayCCCDrive-through in association with food service, where permitted by Bexley City Charter-CC <td></td> <td></td> <td></td> <td>- D</td> <td>- D</td> <td></td> <td></td> | | | | - D | - D | | |
| Durdoor facility in association with other permitted use as specified in Main Street GuidelinesPOutdoor facility in association with permitted use-CCDrive-through or outdoor facility in association with a non-food permitted use other than outdoor displayCCCDrive-through in association with food service, where permitted by Bexley City Charter-CCHotel or motelCCCOther commercial parking lotCCCC-COther district-CCCC-CBed and BreakfastCCCCCCPPPublic usesCCCCCCPPPublic service facilityCCCCCCP- | | | | | | | |
| other permitted use as specified in Main Street Guidelines-CCCOutdoor facility in association with permitted use-CCDrive-through or outdoor facility in association with a non-food permitted use other than outdoor displayCCCDrive-through in association with food service, where permitted by Bexley City Charter-CCHotel or motelCC-C-CCommercial parking lotC-CC-COther commercial or office uses similar to permitted uses and fulfilling intent of the districtCCCCC | | | | r | r | r | r |
| Street GuidelinesCCC-Outdoor facility in association with permitted use-CCDrive-through or outdoor facility in association with a non-food permitted use other than outdoor displayCCDrive-through in association with food service, where permitted by Bexley City Charter-CCHotel or motelCCCCCommercial parking lotCCC-C-Other commercial or office uses similar to permitted uses and fulfilling intent of the districtCCCC-Bed and BreakfastCCCCCPBoarding HousezzCCCPQuasi-public usesCCCCPPublic service facilityCCCCP | | P | | | | - | - |
| Outdoor facility in association with permitted use-CCDrive-through or outdoor facility in association with a non-food permitted use other than outdoor displayCCDrive-through in association with food service, where permitted by Bexley City Charter-CCHotel or motelCCCCommercial parking lotCC-COther commercial or office uses similar to permitted uses and fulfilling intent of the districtCCCCBed and BreakfastCCPublic usesCCCCCPQuasi-public usesCCCCPPublic service facilityCCCCCP | | | | | | | |
| permitted useCCC-Drive-through or outdoor facility in association with a non-food permitted use other than outdoor displayCCDrive-through in association with food service, where permitted by Bexley City Charter-CHotel or motelCCCHotel or motelCC-CCommercial parking lotC-C-C-Other commercial or office uses similar to permitted uses and fulfilling intent of the districtCCCC-Bed and BreakfastCCCCCPPDublic usesCCCCPPPublic service facilityCCCCP | | | C | C | | | |
| Drive-through or outdoor facility in association with a non-food permitted use other than outdoor displayCCDrive-through in association with food service, where permitted by Bexley City Charter-CHotel or motelCCCCommercial parking lotCC-C-COther commercial or office uses similar to permitted uses and fulfilling intent of the districtCCCCBed and BreakfastCCCCCCPBudring HouseCCCCCPQuasi-public usesCCCCPPublic service facilityCCCCC | | - | L C | C | | - | |
| association with a non-food permitted use other than outdoor display-CDrive-through in association with food service, where permitted by Bexley City Charter-CHotel or motelCCC-Commercial parking lotCC-C-Other commercial or office uses similar to permitted uses and fulfilling intent of the districtCCC-CBed and BreakfastCCPublic usesCCCCPPQuasi-public usesCCCCPPublic service facilityCCCCCP | | C | C | | | - | |
| use other than outdoor display </td <td></td> <td>L C</td> <td>C C</td> <td>-</td> <td>-</td> <td>-</td> <td>-</td> | | L C | C C | - | - | - | - |
| Drive-through in association with food service, where permitted by Bexley City Charter-CHotel or motelCCCC-Commercial parking lotCCC-C-Other commercial or office uses similar to permitted uses and fulfilling intent of the districtCCCCBed and BreakfastCCCPublic usesCCCCCPPBoarding House22CCCPQuasi-public usesCCCCPPublic service facilityCCCCC | | | | | | | |
| service, where permitted by Bexley City Charter C C - C - Hotel or motel C C - C - Commercial parking lot C - C - C Other commercial or office uses similar to permitted uses and fulfilling intent of the district C C C C - C Bed and Breakfast C - - C - Public uses C C C C P Boarding House z z z C C Quasi-public uses C C C P Public service facility C C C C | | | C | | | | |
| Charter C C C - C - Hotel or motel C C - - C - Commercial parking lot C - C - C - Other commercial or office uses similar to permitted uses and fulfilling intent of the district C C C C - C Bed and Breakfast C - - C - - Public uses C C C C P Boarding House - - C P Quasi-public uses C C C C P Public service facility C C C C C | | | Ŭ | | | | |
| Hotel or motelCC-C-Commercial parking lotC-C-C-Other commercial or office uses similar to permitted uses and fulfilling intent of the districtCCCC-CBed and BreakfastCC-CPublic usesCCCCCPPQuasi-public usesCCCCPPPublic service facilityCCCCCP | | | | | | | |
| Commercial parking lot C - C - C - C - C - C - C - C - C - C - C - C - C - C - C - - C - - C - - C - - C - - C - - C - - C - - C - - - C - - C - - - C - - - C - - - C - - - C - - - C - - - C - - - - - - C - - - - C - <td></td> <td>С</td> <td>С</td> <td></td> <td></td> <td>С</td> <td></td> | | С | С | | | С | |
| Other commercial or office uses similar to permitted uses and fulfilling intent of the districtCCC-C-Bed and BreakfastCCPublic usesCCCCCPBoarding HousezzzCCPQuasi-public usesCCCCPPublic service facilityCCCCC | | | - | | | | |
| to permitted uses and fulfilling intent of the district - - - C - Bed and Breakfast C - - C - - Public uses C C C C P Boarding House _ _ _ _ _ _ Quasi-public uses C C C C P Public service facility C C C C C | | | С | | | | |
| the district C - - C - Bed and Breakfast C - - C - Public uses C C C C P Boarding House - - - C P Quasi-public uses C C C - C Public service facility C C C C C | | | | | | | |
| Bed and BreakfastCC-Public usesCCCCCPBoarding HouseQuasi-public usesCCCCCPPublic service facilityCCCCCC | | | | | | | |
| Public uses C C C C C P Boarding House C C P Quasi-public uses C C C C Public service facility C C C C C C C | | С | - | - | - | С | - |
| Boarding House C Quasi-public uses C C C - C Public service facility C C C C C | | | С | С | С | | Р |
| Quasi-public uses C C C C P Public service facility C C C C C P | | | | | | ÷ | - |
| Public service facility C C C C C C | | | | | | | |
| | | | | | С | | |
| Commercial amusement and recreation C C C C C | Commercial amusement and recreation | C | C | C | - | - | - |

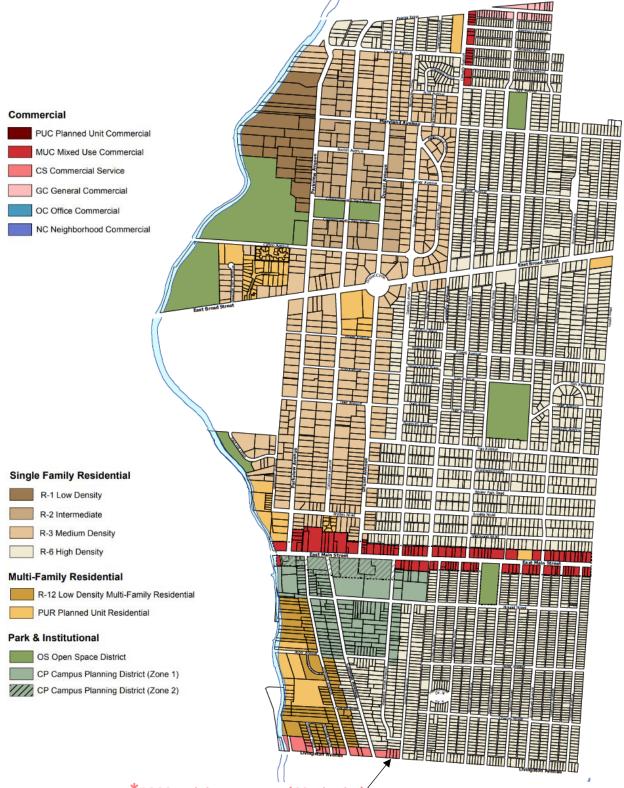
| ZONING DISTRICT USES – COMMERCIAL / INSTITUTIONAL | | | | | | |
|---|-----|----|----|---------------|---------------|----|
| USES | MUC | CS | GC | CP: ZONE 1 | CP: ZONE 2 | OS |
| Funeral homes | С | С | С | - | С | - |
| Campus uses | - | - | - | Р | Р | - |
| R-6 permitted uses (see Chapter 1252) | - | - | - | Р | | - |
| R-12 permitted uses (see Chapter 1252) | - | - | - | Р | | - |
| Institutional uses associated with campus uses | | - | | С | - | - |
| * P = Permitted Use; C = Conditional Use | | | | | | |

1262.02 MINIMUM NUMBER OF SPACES REQUIRED (Red indicates amended items from 2020)

A minimum number of off-street parking spaces shall be provided in accordance with the following schedule:

| | 1105 | |
|---------------|---|--|
| | USE | REQUIRED OFF-STREET |
| | | PARKING SPACES |
| (a) | Residential in districts R-1, R-2, R-3 and R-6 | Two-2_spaces per dwelling unit |
| (b) | Residential in district R-12 | 1.5 spaces per <u>dwelling</u> unit |
| <u>(c)</u> | Residential in district MUC | <u>1 space per dwelling unit</u> |
| (e <u>d</u>) | High-intensive commercial uses, including eating | One space per 250 square feet of net |
| | and drinking places, barber and beauty shops, quick | floor area |
| | service food stores, cafeteria and similar uses | |
| (<u>de</u>) | Low-intensive commercial uses, including home | One space per 500 square feet of net |
| | furnishings and large item display establishments | floor area |
| (e <u>f</u>) | Special commercial uses with unique parking | Based on substantiated user estimates, |
| | characteristics, e.g. hotel, theater or bowling alley | but in no case less than one space per |
| | | 500 square feet of net floor area |
| (fg) | Retail sales, service or office uses, not classified | One space per 300 square feet of net |
| | above | floor area |
| (<u>gh</u>) | Public and quasi-public uses | One per 5 seats in any public assembly |
| | | area, or 1 space per 400 square feet of |
| | | net floor area if no assembly area exists. |

Bexley Zoning Map



*2300 E Livingston Ave (CS District)